





Interactive Digital Map Project

A Comprehensive Solution for User-Generated Content









Project Overview

Welcome to the presentation on the Interactive Digital Map Project. Our goal is to create an engaging platform where users can create accounts, post content, and interact with an interactive map.

This solution aims to enhance user engagement, promote content creation, and provide an interactive experience for our audience. Our target users include individuals and companies looking for a dynamic way to share information and engage with their communities.

Kleo Theme Introduction

The foundation of our project is the Kleo theme, a versatile and responsive WordPress theme. Kleo is known for its seamless integration with BuddyPress and Ultimate Member, offering a user-friendly interface and robust customization options. This theme ensures our website is both visually appealing and functionally efficient.

Kleo offers numerous benefits, including a modern and responsive design that looks great on all devices. It provides a user-friendly interface that enhances the user experience. Moreover, its integration capabilities allow us to easily incorporate essential plugins for extended functionality.





User Registration with BuddyPress/Ultimate Member

To manage user registrations and profiles, we will utilize BuddyPress or Ultimate Member. These plugins allow users to create accounts, complete their profiles, and manage their information. Key features include customizable profile fields, user roles, and privacy settings.

User Experience Flow

- 1. Visit the Website: Users navigate to our website.
- 2. Create an Account: Users sign up by providing their details.
- 3. Complete Profile: Users fill in their profile information.
- 4. Log In: Users log in to access the map features.

This streamlined process ensures users can quickly and easily engage with our platform.





Content Submission with WP User Frontend

The WP User Frontend plugin enables users to submit content directly from
the front end. Users can fill in customizable forms to submit their pins, write
descriptions, and upload photos. This makes the content submission
process simple and intuitive.

Form Integration Process

- 1. Access the Form: Users access the submission form from their account.
- 2. Fill in Details: Users provide the necessary information, including location, text, and photos.
- 3. Submit the Form: Users submit their content for review and posting.

This ensures a seamless experience for users to contribute content to the map.







Interactive Map Introduction




The interactive map is powered by the WP Map Maker Pro plugin. This plugin allows us to create customizable maps where users can add pins, descriptions, and photos. Key features include interactive elements and an intuitive interface for both users and administrators.

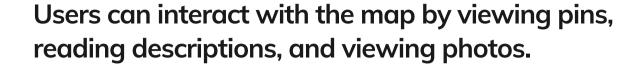
Map Integration Process

- 1. Place a Pin: Users can click on the map to place a pin at their desired location.
- 2. Add Description and Photos: Users add a description and upload photos to the pin.
- 3. Save and Display: The pin is saved and displayed on the map for others to view.

This process allows users to easily contribute to the interactive map.



User Interaction Features



This interactive feature promotes user engagement and allows for a richer experience as users explore the content posted by others.

Content Moderation and Management

To ensure quality and appropriateness of the content, administrators can review submissions before they go live.

This process helps maintain the integrity of the platform and ensures that all content meets our standards.









Project Summary

In summary, our Interactive Digital Map Project leverages the Kleo theme and essential plugins to create a dynamic platform for user engagement and content creation.

This solution is designed to be user-friendly, interactive, and beneficial for both individuals and companies.





Thank you for your attention!

I now welcome any questions or feedback you may have about the project.